# SALTÖ

## NATURE RESERVE IN KOSTERHAVET



INAUGURATED: 1966 (renewed 2011)

AREA: approx 396 hectare, of which 193 hectare land and

203 hectare water

LOCAL COUNCIL: Strömstad

COUNTY: Bohuslän

Kosterhavet comprises Kosterhavet Marine National Park and adjacent areas that include not only Saltö but also the nature reserves of Koster Islands, Västra Rossö and Nord Långö. The area is one of Sweden's most biologically diverse, with about 12,000 different animal and plant species above and below the surface.

#### CONTACT / GETTING HERE

kosterhavet.vastragotaland@lansstyrelsen.se Telephone: +46 10 224 40 00, www.kosterhavet.se

Saltő is located 14 km southwest of Strömstad. You can get here by Västtrafik bus or private car. In summer tour boats may operate, check with the tourist offices.

Adjacent to the car park is a small kiosk (open summer only), toilets and information about the nature reserve as well as the National Park.














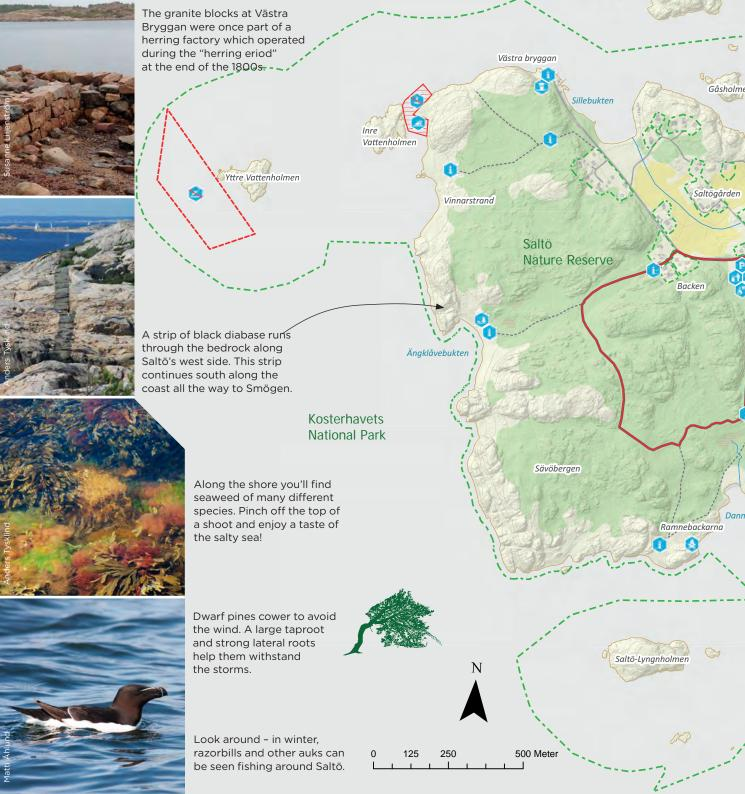


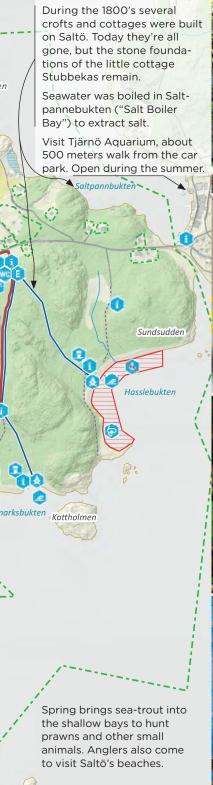














The Swallowtail butterfly can have a wingspan of 9 cm, and has characteristic "tails" to the wings.





#### REGULATIONS

You're welcome to visit Saltö Nature Reserve, but remember you're not allowed to:

- · dig up plants
- bring dogs without a leash
- · overnight or camp in any way
- start a fire other than at designated places
- · cycle or drive motor vehicles other than on roads
- remove, stack or move stones
- take off or land any airborn craft, including drones
- damage, drill, carve in or paint on rock, ground or stone
- park other than in the designated parking lot
- moor or anchor in natural harbours for more than two nights in a row at the same place
- allow engines to idle and use motorised generators
- pull up, moor boats or anchor within anchor ban areas (May 15 to Aug 31)
- anchor or use any fishing gear in the fishing prohibition area.

Complete regulations can be read at www.kosterhavet.se.

#### **KEY**

Entrence to Kosterhavet National Park

Swimming spot

Parking

🕕 Bi

i Information

Anchor ban

wc wo

\_

¿wc Accessible WC

Skogsstigen (walking trail)

🔢 Dry toilet

---- Unmarked walking trail

Fishing prohibition

Snorkel trail

Cycling allowed

Anchor ban area

🙎 Fireplace

Fishing prohibition area

🚣 Picnic area

Saltö Nature Reserve





From the left: Blue mussel *Mytilus edulis* Razor clam *Ensis sp.* Seastar *Asterias rubens* 

# **SEA GREETINGS**

Saltö Nature Reserve is almost as much water as land. Quiet days in autumn and winter are perfect for a quiet stroll on the deserted beaches. There are plenty of shells and seaweed cast up by the waves. An unusually large blue mussel shell could be a horse clam. Horse mussels can grow to more than 50 years old, and build underwater reefs with polychaete worms, barnacles, hydroids and many other residents.

## SURF BEACHES

The west side of Saltö is exposed to heavy swells. At Vinnarstrand and Kobukten, the waves have washed away the sand and earth, exposing large boulder and cobble fields left behind after the glaciers. From the sea, you can clearly see ancient shorelines in these cobble-stones – a legacy of times when sea levels were much higher.

## FISHING FARMERS

Saltö has probably been inhabited since the Middle Ages. For a long time the islanders survived on small-holdings and fishing. In winter, fish catches were dominated by cod, and in summer by mackerel. Then, as now, there was good income from lobster fishing in the autumn.

The open areas northwest of the car park were once cultivated. Today they are maintained as open meadows to promote plant diversity.

# PINE TREES AND SEA

Saltö's undulating terrain is characterised by rocky outcrops and narrow valleys, but there's plenty of easy walking trails that criss-cross the island. Follow them through the tall pine trees where patches of pink twinflowers cover the mossy forest floor and chanterelle mushrooms grow in autumn. Continue up the rocky outcrops with gnarled old pines and cuplichens that crunch underfoot. On the west side of the island the shore can be quite steep and rocky, though there are also beaches of cobble-stones. From here you get a good view over the islands and skerries of the Kosterhayet National Park

There are many nice places to swim around the island. Smooth rocks and secret sandy coves await those who go exploring. Hasslebukten is a shallow and popular sandy beach – and home to one of Kosterhavet's snorkel trails, a shallow-water trail with information about life below the surface.



Twin-flower Linnea borealis

#### FORESTS FULL OF LIFE

In the valleys toward Hasslebukten, Danmarksbukten and Ängklåvbukten, tall pines form stately forests. There are large populations of evergreen plants such as Arctic starflower and several species of Pyrola. In summer, heath spotted orchid and other protected orchid species flower here. The trees grow quickly on these sandy soils; despite their size, most of them are "only" about 80 years old. The gnarled pine trees that grow on the rocky outcrops are much older, often several hundred years. Here you can quickly find yourself in old-growth forest with twisted trunks and over-turned trees. Young fir saplings grow in the damper places.

Deer, fox, hare and squirrels all thrive in Saltö's forests. Walking on the rocky outcrops, you may suddenly find you're standing in the middle of steaming fresh moose droppings! Year-round you can hear the *perrerritt* of crested tits as they look for insects in the tree-bark.

## HARDY BEACH PLANTS

Lyme grass, sea lavender and sea holly grow on the sand and gravel beaches. They are hardy species that can tolerate the wind and salt-spray. In the sandy meadows look for catsfoot, milkwort and Nottingham catchfly, which grows in tufts and can be recognized by its white, deeply cleft petals.



The thistle-like sea holly is a protected species and is rare on Saltö. The blue-green leaves have a waxy coating that protects them against the wind and salt-spray.